# IN THE UNITED STATES DISTRICT COURT FOR THE DISTRICT OF NEW MEXICO

UNITED STATES OF AMERICA, for Itself and as Trustee for the Zuni Indian Tribe, Navajo Nation and Ramah Band of Navajos and STATE OF NEW MEXICO, ex rel. STATE ENGINEER,

Plaintiffs.

and

ZUNI INDIAN TRIBE, NAVAJO NATION,

Plaintiffs in Intervention,

v.

STATE OF NEW MEXICO COMMISSIONER OF PUBLIC LANDS,

and

A & R PRODUCTIONS, et al.,

Defendants.

No. 01cv00072-MV/WPL

ZUNI RIVER BASIN ADJUDICATION

Sub-area 7

**Subfile No.** ZRB-3-0031

## **CONSENT ORDER**

The Court, having considered the agreement between the Plaintiffs, the United States of America ("United States") and the State of New Mexico ex rel. State Engineer ("State"), and:

L.B. TARRY, WAYNE CHILDERS, BARBARA O'BRYON, WINONA WALTON, OLIVIA CARNEY, CYNTHIA LEWIS, ROBERTA HAY, FRANK TARRY, & UNKNOWN HEIRS OF DORIS CHICK

("Defendant") concerning the Defendant's right(s) to use the public waters of the Zuni River Stream System, Sub-area 7, as set forth below FINDS:

Consent Order Page 1 **Subfile No.** ZRB-3-0031

- 1. The Court has jurisdiction over the United States, the State, the Defendant and the subject matter of this suit.
- 2. As evidenced by the parties' signatures below, the United States, the State, and the Defendant are in agreement concerning all elements of the right(s) of the Defendant set forth in paragraph 4 of this Consent Order to divert and use the public waters of the Zuni River Stream System, Sub-area 7. This Consent Order and the parties' respective signatures below evidence the entire agreement between the United States, the State, and the Defendant regarding the elements of the water right(s) adjudicated by this Consent Order.
- 3. There is no just reason to delay entry of this Consent Order as a final judgment as between the United States, the State, and the Defendant regarding the elements of the claims of the Defendant adjudicated by this Consent Order.
- 4. The right(s) of the Defendant to divert and use the public waters of the Zuni River Stream System, Sub-area 7, is as set forth below:

## STOCK POND

Map Label: 7A-8-SP01

**Purpose of Use:** Livestock

**Priority Date:** 1/1/1972

**Source of Water:** Surface Runoff

**Point of Diversion:** Not Applicable

#### **Amount of Water:**

**Depth (ft)** 6.0

Surface Area (sq.ft): 23,370

**Storage Impoundment Volume (ac-ft):** 1.931

**Pond Location:** As shown on Hydrographic Survey Map 7A-8

Consent Order Page 2 Subfile No. ZRB-3-0031

**S.** 17 **T.** 05N **R.** 16W **1/4, 1/16, 1/64** NW SE NE

**X(ft)** 2,508,505 **Y(ft):** 1,333,524

New Mexico State Plane Coordinate System, West Zone, NAD 1983

Dam height (if greater than 9 ft)

## STOCK POND

Map Label: 7A-8-SP02

**Purpose of Use:** Livestock

**Priority Date:** 1/1/1972

**Source of Water:** Well

**Point of Diversion:** Fills from well 7A-8-W02 (Location X(ft): 2,507,662; Y(ft):

1,330,491);

**Amount of Water:** 

**Depth (ft)** 3.0

Surface Area (sq.ft): 1,046

**Storage Impoundment Volume (ac-ft):** 0.043

**Pond Location:** As shown on Hydrographic Survey Map 7A-8

**S.** 17 **T.** 05N **R.** 16W **1/4, 1/16, 1/64** SW SE SW

**X(ft)** 2,507,650 **Y(ft)**: 1,330,478

New Mexico State Plane Coordinate System, West Zone, NAD 1983

Dam height (if greater than 9 ft)

## **WELL**

**Map Label:** 7A-8-W01

**OSE File No:** None

**Priority Date:** 1/1/1971

**Purpose of Use:** NON 72-12-1 DOMESTIC

**Well Location:** As shown on Hydrographic Survey Map 7A-8

**S.** 18 **T.** 05N **R.** 16W **1/4, 1/16, 1/64** SW SW NW

**X** (ft) 2,501,206 **Y** (ft): 1,330,933

New Mexico State Plane Coordinate System, West Zone, NAD 1983

**Amount of Water:** 0.7 ac-ft per annum

## **WELL**

**Map Label:** 7A-8-W02

**OSE File No:** None

**Priority Date:** 1/1/1940

**Purpose of Use:** NON 72-12-1 LIVESTOCK WATERING

**Well Location:** As shown on Hydrographic Survey Map 7A-8

**S.** 17 **T.** 05N **R.** 16W **1/4, 1/16, 1/64** SW SE SW

**X** (**ft**) 2,507,662 **Y** (**ft**): 1,330,491

New Mexico State Plane Coordinate System, West Zone, NAD 1983

**Amount of Water:** 0.672 ac-ft per annum

- 5. Defendant has no right to divert and use the public waters of the Zuni River Stream System, Sub-areas 7, except as set forth in this Consent Order and other orders entered by this Court in this cause.
- 6. The Defendant, and Defendant's successors, representatives, heirs and assigns, should be enjoined from any diversion or use of the public waters of the Zuni River Stream System, Sub-areas 7, except in strict accordance with this Consent Order and other orders of the Court in this cause.
  - 7. The water right(s) described herein, if any, are adjudicated as between the

United States, the State, and the Defendant, subject to the right of any other water right claimant with standing to object prior to the entry of a final decree.

IT IS THEREFORE ORDERED that the right(s) of the Defendant to divert and use the public waters of the Zuni River Stream System, Sub-areas 7, are adjudicated as set forth herein, as between the United States, the State, and the Defendant. The Defendant, and Defendant's successors, representatives, heirs and assigns, are hereby enjoined from any diversion or use of the public waters of the Zuni River Stream System, Sub-areas 7, except in strict accordance with this Consent Order and other orders of this Court in this cause. The Court enters this Consent Order as a partial final judgment, binding on the United States, the State, and the Defendant as to the elements of Defendant's water right(s) set forth herein, subject to the right of any other water right claimant with standing to object prior to the entry of a final decree, and subject to the terms of the final decree in this proceeding.

	MARTHA VAZQUEZ UNITED STATES DISTRICT JUDGE
Approved:	
WILLIAM P. LYNCH UNITED STATES MAGISTRATE HIDGE	

ACCEPTED: L.B. TARRY 6/18/15

DATE

ADDRESS: 6// LAGUNA St.
Belen, NM 87002

U.S. Department of Justice South Terrace, Suite 370 999 18th Street Denver, CO 80202 (303) 844-1343

ACCEPTED: WAYNE Childers JUNE 13, 2015
WAYNE CHILDERS DATE

BELEN, TVM 87002

Barbara O'Bryon DATE ACCEPTED:

ADDRESS:

296 Northwood Terrace Williamstown, WV 26187

ACCEPTED: WINONA WALTON DATE

ADDRESS: 1523 12th are
Safford, AZ 85546

Consent Order

ACCEPTED: Olivia Carry 7-28-205
OLIVIA CARNEY DATE

ADDRESS: P.O. BOX76/ Fence Lake, NM 873/5

ACCEPTED: CYNTHIA LEWIS DATE

ADDRESS: BOX 7/1

Ramah NM 87321

ADDRESS:

ROBERTA HAY DATE

P.O. Bop 163

Adrian, on. 97901

ACCEPTED: FRANK TARRY TARRY DATE

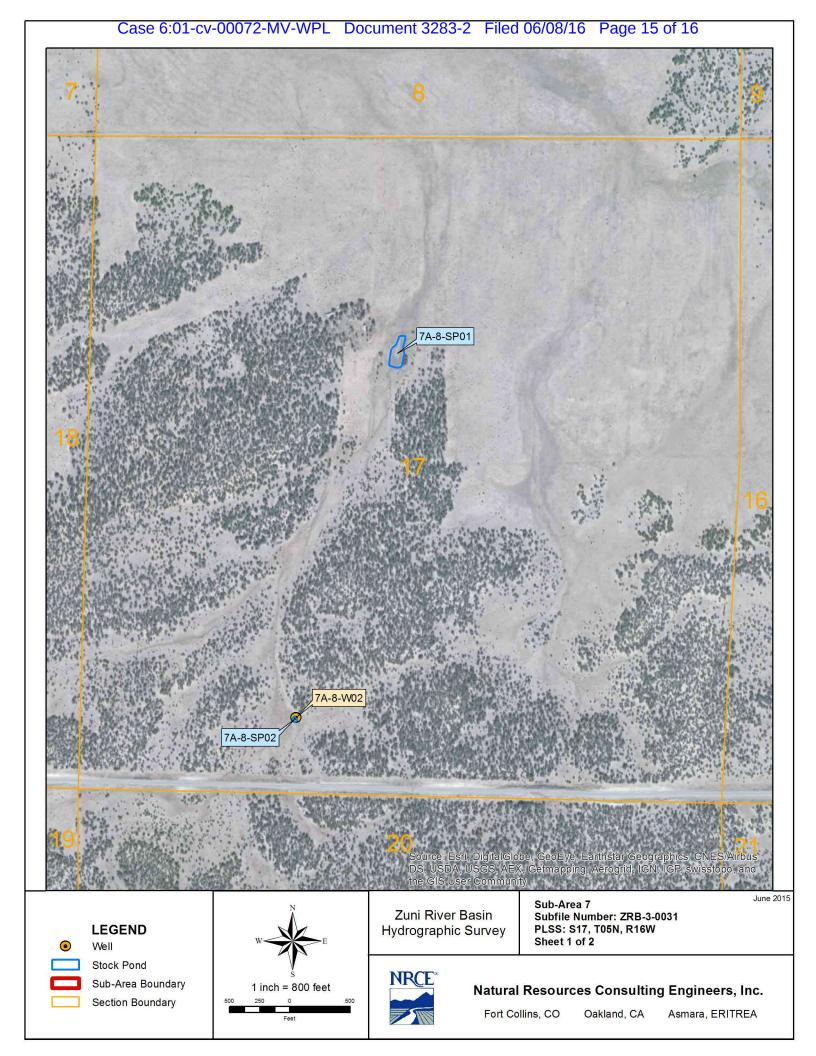
ADDRESS: #6 Yucca Pl BELEN. N. M. 87002

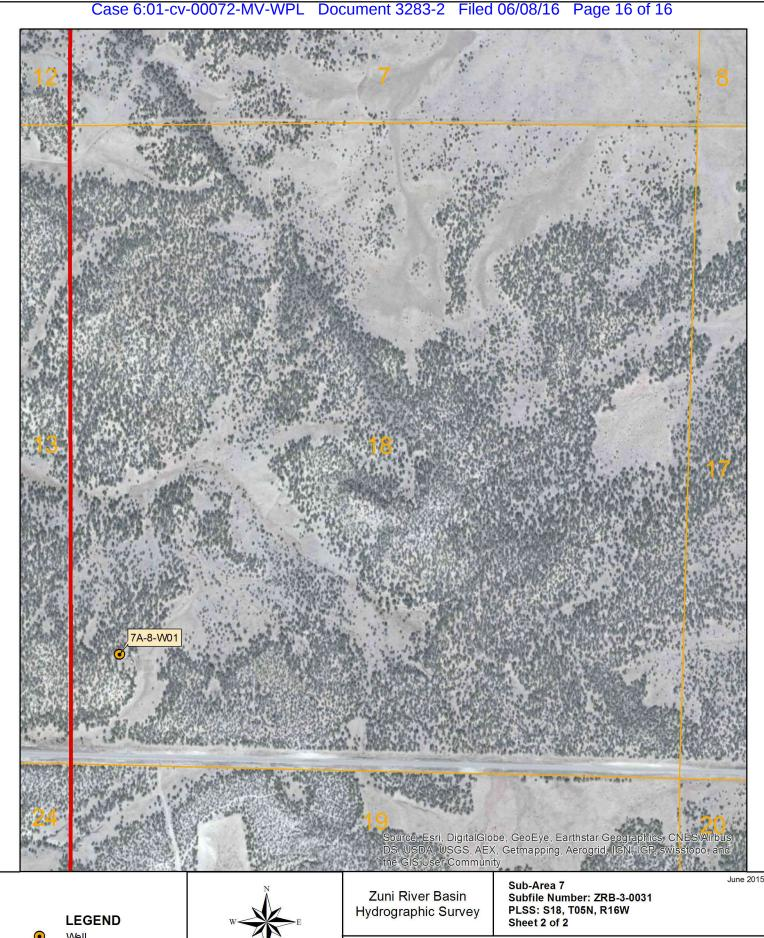
COUNSEL FOR THE DEFENDANT (IF REPRESENTED):	
	DATE
COUNSEL FOR THE UNITED STATES:	
35	6.8.16
ANDREW "GUSS" GUARINO	DATE
U.S. Department of Justice	
South Terrace, Suite 370	
999 18th Street	
Denver, CO 80202	
(303) 844-1343	

EDWARD C. BAGLEY


Special Assistant Attorney General
Office of the State Engineer

P.O. Box 25102 Santa Fe, NM 87504 (505) 827-6150





Sub-Area Boundary Section Boundary



Natural Resources Consulting Engineers, Inc. Fort Collins, CO Oakland, CA

Asmara, ERITREA