IN THE UNITED STATES DISTRICT COURT FOR THE DISTRICT OF NEW MEXICO

UNITED STATES OF AMERICA, for Itself and as Trustee for the Zuni Indian Tribe, Navajo Nation and Ramah Band of Navajos and STATE OF NEW MEXICO, ex rel. STATE ENGINEER,

Plaintiffs,

and

ZUNI INDIAN TRIBE, NAVAJO NATION,

Plaintiffs in Intervention,

v.

STATE OF NEW MEXICO COMMISSIONER OF PUBLIC LANDS, and A & R PRODUCTIONS, et al.,

, .

Defendants.

No. 01cv00072-MV/WPL

ZUNI RIVER BASIN ADJUDICATION

Sub-area 7

Sı

CONSENT ORDER

The Court, having considered the agreement between the Plaintiffs, the United States of America ("United States") and the State of New Mexico ex rel. State Engineer ("State"), and:

THE ROSIE P. JONES TRUST AGREEMENT DATED MARCH 16, 2015

("Defendant") concerning the Defendant's right(s) to use the public waters of the Zuni River Stream System, Sub-area 7, as set forth below FINDS:

Consent Order Page 1 Subfile No. ZRB-3-0086

- 1. The Court has jurisdiction over the United States, the State, the Defendant and the subject matter of this suit.
- 2. As evidenced by the parties' signatures below, the United States, the State, and the Defendant are in agreement concerning all elements of the right(s) of the Defendant set forth in paragraph 4 of this Consent Order to divert and use the public waters of the Zuni River Stream System, Sub-area 7. This Consent Order and the parties' respective signatures below evidence the entire agreement between the United States, the State, and the Defendant regarding the elements of the water right(s) adjudicated by this Consent Order.
- 3. There is no just reason to delay entry of this Consent Order as a final judgment as between the United States, the State, and the Defendant regarding the elements of the claims of the Defendant adjudicated by this Consent Order.
- 4. The right(s) of the Defendant to divert and use the public waters of the Zuni River Stream System, Sub-area 7, is as set forth below:

POND

Map Label: 7A-8-SP16

Purpose of Use: Livestock

Priority Date: 12/31/1972

Source of Water: Surface Runoff

Point of Diversion: Not Applicable

Amount of Water:

Depth (ft): 5.0

Surface Area (sq.ft): 8,323

Storage Impoundment Volume (ac-ft): 0.573

Pond Location: As shown on Hydrographic Survey Map 7A-8

S. 19 **T.** 05N **R.** 16W **1/4, 1/16, 1/64:** SW NW NW

X(ft): 2,500,886 **Y(ft):** 1,327,213

New Mexico State Plane Coordinate System, West Zone, NAD 1983

Dam height (if greater than 9 ft):

POND

Map Label: 7A-8-SP17
Purpose of Use: Livestock

Priority Date: 12/31/1972

Source of Water: Surface Runoff

Point of Diversion: Not Applicable

Amount of Water:

Depth (ft): 4.0

Surface Area (sq.ft): 25,937

Storage Impoundment Volume (ac-ft): 1.429

Pond Location: As shown on Hydrographic Survey Map 7A-8

S. 19 **T.** 05N **R.** 16W **1/4, 1/16, 1/64:** SW NW NE

X(ft): 2,501,893 **Y(ft):** 1,327,068

New Mexico State Plane Coordinate System, West Zone, NAD 1983

Dam height (if greater than 9 ft):

- 5. Defendant has no right to divert and use the public waters of the Zuni River Stream System, Sub-areas 7, except as set forth in this Consent Order and other orders entered by this Court in this cause.
- 6. The Defendant, and Defendant's successors, representatives, heirs and assigns, should be enjoined from any diversion or use of the public waters of the Zuni River Stream System, Sub-areas 7, except in strict accordance with this Consent Order

and other orders of the Court in this cause.

7. The water right(s) described herein, if any, are adjudicated as between the United States, the State, and the Defendant, subject to the right of any other water right claimant with standing to object prior to the entry of a final decree.

IT IS THEREFORE ORDERED that the right(s) of the Defendant to divert and use the public waters of the Zuni River Stream System, Sub-areas 7, are adjudicated as set forth herein, as between the United States, the State, and the Defendant. The Defendant, and Defendant's successors, representatives, heirs and assigns, are hereby enjoined from any diversion or use of the public waters of the Zuni River Stream System, Sub-areas 7, except in strict accordance with this Consent Order and other orders of this Court in this cause. The Court enters this Consent Order as a partial final judgment, binding on the United States, the State, and the Defendant as to the elements of Defendant's water right(s) set forth herein, subject to the right of any other water right claimant with standing to object prior to the entry of a final decree, and subject to the terms of the final decree in this proceeding.

UNITED STATES DIS

UNITED STATES DISTRICT JUDGE

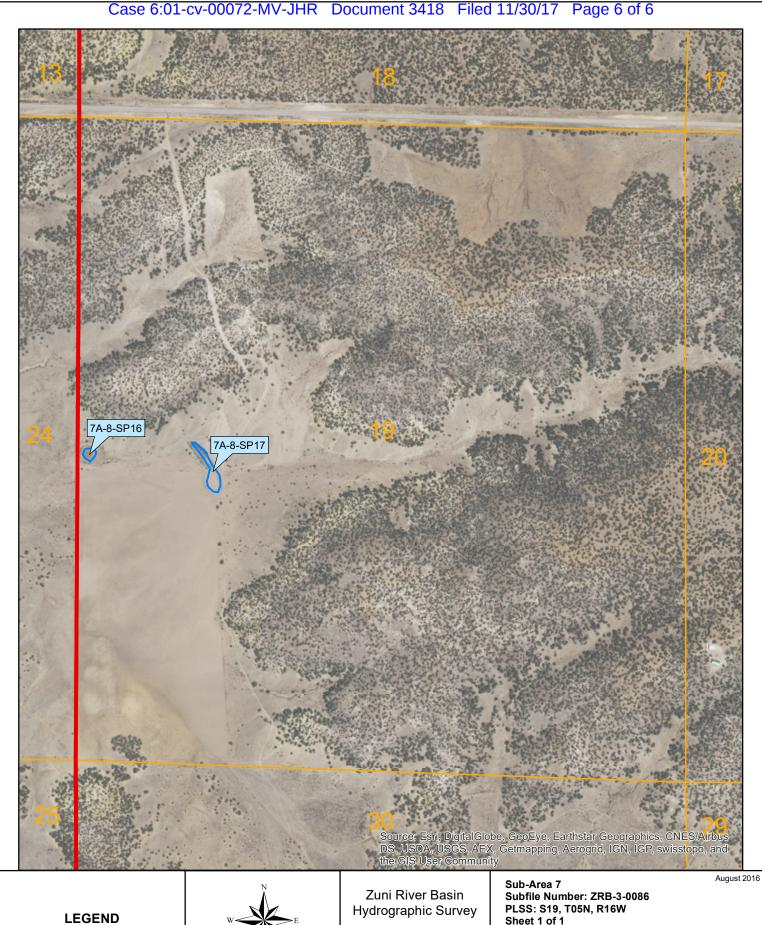
Approved:

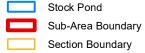
JERRY H. RITTER, JR.


UNITED STATES MAGISTRATE JUDGE

Consent Order Page 4 Subfile No. ZRB-3-0086

ACCEPTED:	CAREN FISCHER, TR	USTEE	9-22 DATE	
ADDRESS:				
COUNSEL FOR	R THE DEFENDANT (II	F REPRESENTED)):	
			DATE	
SAMUEL D. Go U.S. Department South Terrace, S 999 18th Street Denver, CO 802 (303) 844-1343	t of Justice Suite 370	S:	9.25.17 DATE	
EDWARD C. BA	t Attorney General te Engineer	MEXICO EX RE	2. STATE EN	111
Consent Order	Pag	e 5	Subfile No.	ZRB-3-0086







Sheet 1 of 1



Natural Resources Consulting Engineers, Inc.

Fort Collins, CO

Oakland, CA

Asmara, ERITREA